7 February 2023





PRELIMINARY SATELLITE-DERIVED DAMAGE ASSESSMENT MARASH / ANTEP EARTHQUAKE (6 February 2023, Mw 7.8)

Latakia city, Syrian Arab Republic

تقرير أولي عن لأضرار في اللاذقية من صور لأقمار الصناعية

زلزال 6 فبراير 2023 ، شدة 7.8 مدينة ا لاذقية، الجمهورية العربية السورية

 $\stackrel{\scriptstyle <}{\star}$ = Further action(s): full assessment to be conducted

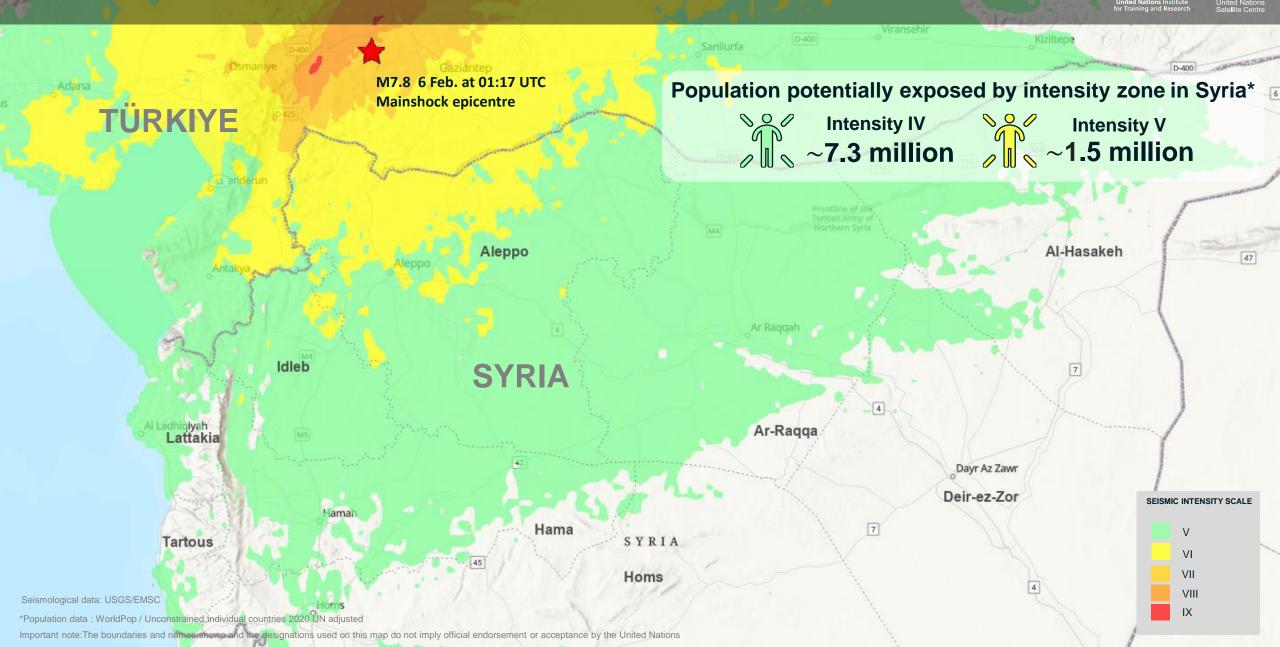








MARASH/ANTEP EARTHQUAKE [6 FEBRUARY 2023, M 7.8]



JNOSAT


Latakia, East of Raml Al janoubi

Destroyed/severely damaged structures observed

Image center: 35°49'1"E 35°30'26"N







Google Earth / 11 Sep. 2021

Pléiades/7 Feb. 2023

Latakia, West of Raml Al janoubi

Potentially damaged structures observed

Image center: 35°47'19"E 35°31'20"N







Google Earth / 30 Jun. 2021

Pléiades/7 Feb. 2023

Latakia, Dam sarkho, Latakia North

Image center: 35°46'41"E 35°32'48"N





Damaged structure observed



Google Earth / 19 Jul. 2021

Pléiades/7 Feb. 2023


Latakia, Tishreen University hospital sector

Image center: 35°47'57"E 35°31'20"N





Potentially damaged structures observed



Google Earth / 30 Jun. 2021

Pléiades/7 Feb. 2023

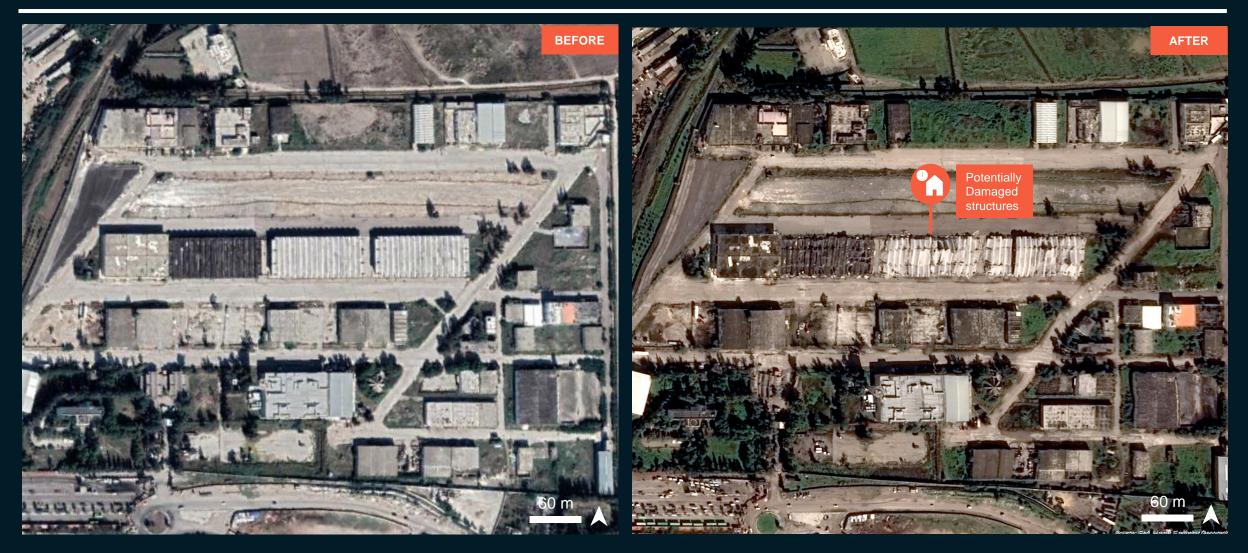
Latakia, Free zones sector

Damaged structures observed

Image center: 35°31'41"N 35°49'54"E







Google Earth / 11 Dec. 2021

Pléiades/7 Feb. 2023

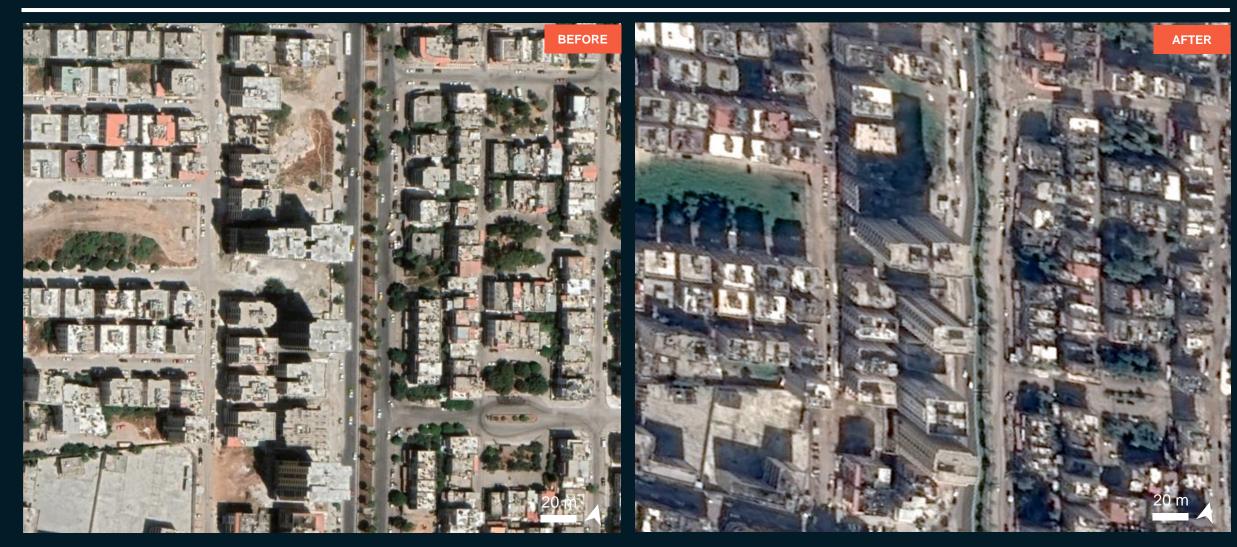
Latakia city, Raml Al shamali

No visible damage

Image center: 35°32'24.2"N 35°46'50.4"E







Google Earth / 30 Jun. 2021

Pléiades / 7 Feb. 2023

SUMMARY OF FINDINGS

UNOSAT

- Scattered damage to buildings observed in some sectors of the city of Latakia;
- Destroyed structures observed east of Raml Al Janubi, Latakia South, as of 7 February 2023;
- Damaged structure observed in Dam sarkho, Latakia North, as of 7 February 2023;
- No visible damage in Raml Al Shamali sector as of 07 February 2023;
- Potentially damaged structure observed in Latakia, Tishreen University hospital sector as of 7 February 2023.

COPYRIGHTS AND SOURCES



Data sources:

(1) Satellite Images (Post-event)

Satellite Data : Pleiades Imagery Date : 7 February 2023 Resolution : 50 cm Copyright : CNES (2023), distribution Airbus D&S Source : Airbus DS

(2) Satellite Images (Pre-event) Satellite Data : KOMPSAT-3 Imagery Date : 22 June 2022 Resolution : 70 cm Copyright : KARI Source : KARI

Google Earth

(3) Ancillary data

Earthquake epicentre: USGS Seismic intensity scales : USGS Main aftershock epicentre : EMSC

Administrative boundaries: United Nations Cartographic Section (UNCS) and United Nations Office for the Coordination of Humanitarian Affairs (UNOCHA), HDX

Analysis: United Nations Satellite Centre (UNOSAT) Production: United Nations Satellite Centre (UNOSAT)





UNOSAT, United Nations Institute for Training and Research (UNITAR)7 bis, Avenue de la Paix, CH-1202 Geneva 2, Switzerland

T +41 22 917 4720 E unosat@unitar.org www.unosat.org